

Southwest Area Plan

Public Workshop #2
June 24, 2008



City of Columbus

Development Department

Planning Division





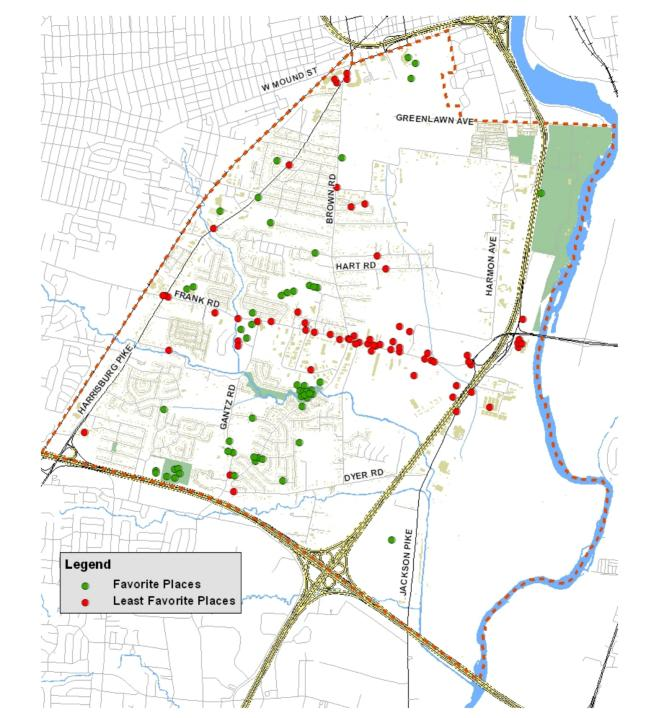
Outline

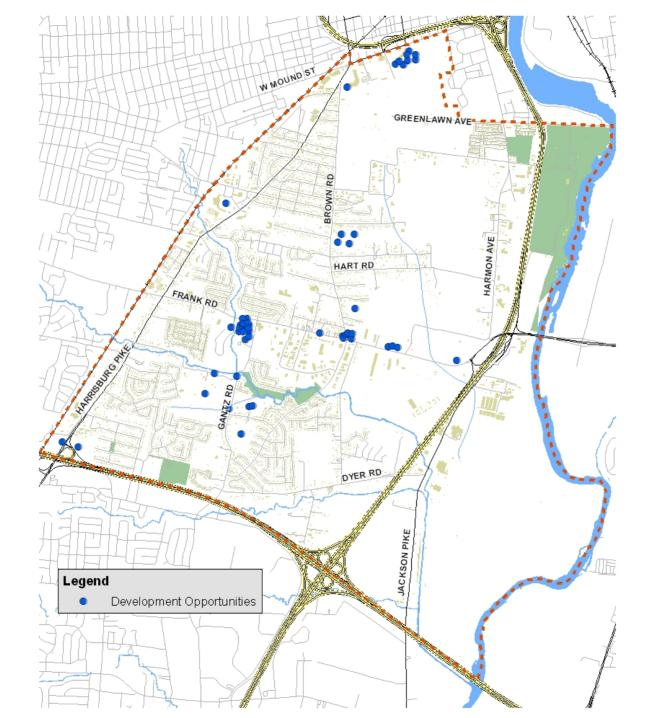
- Recap of previous Public Meeting
- Priorities and Issues
- Urban Design Overview
- Design Workshop Breakout Sessions
- Recap of Each Breakout Group

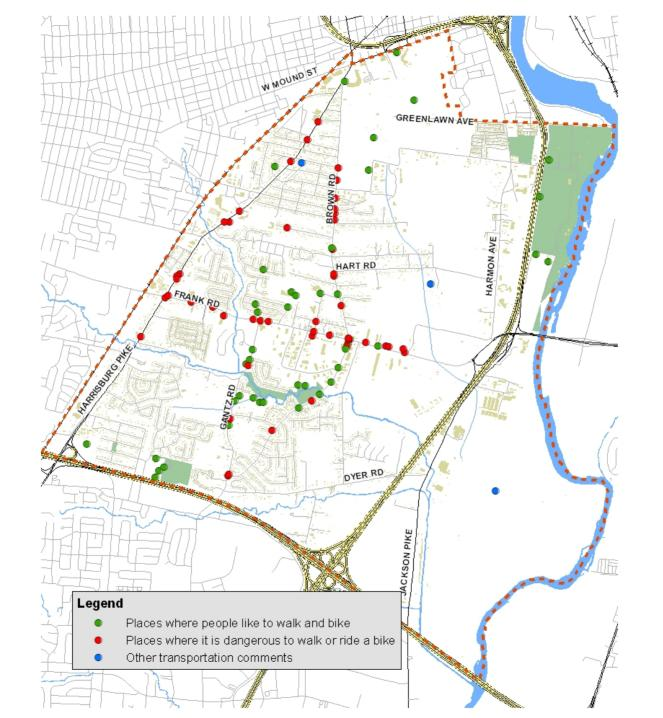


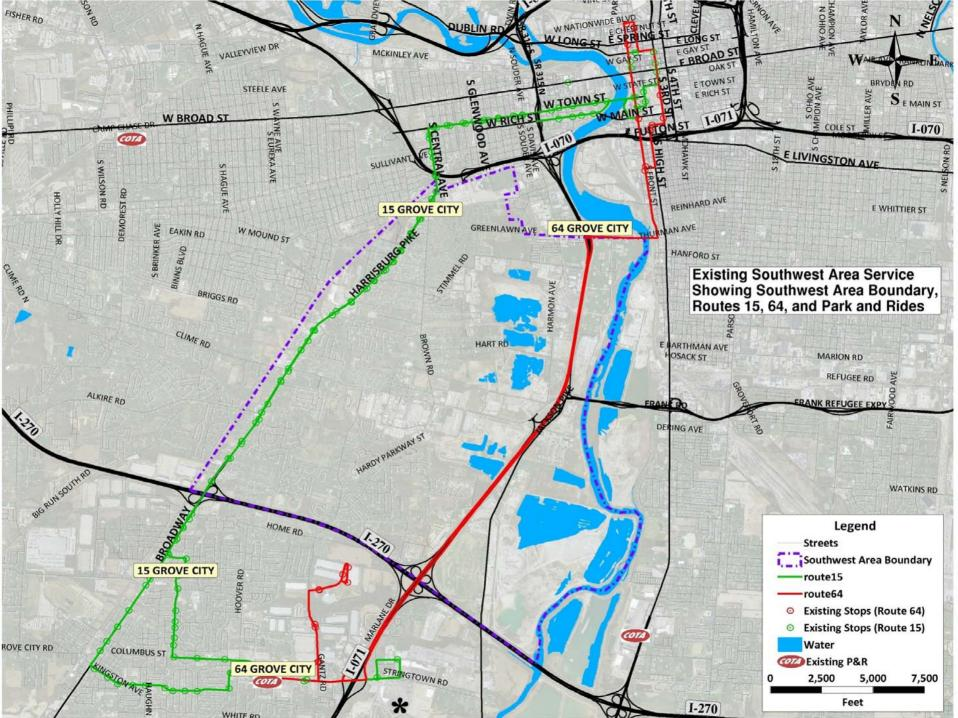
Recap

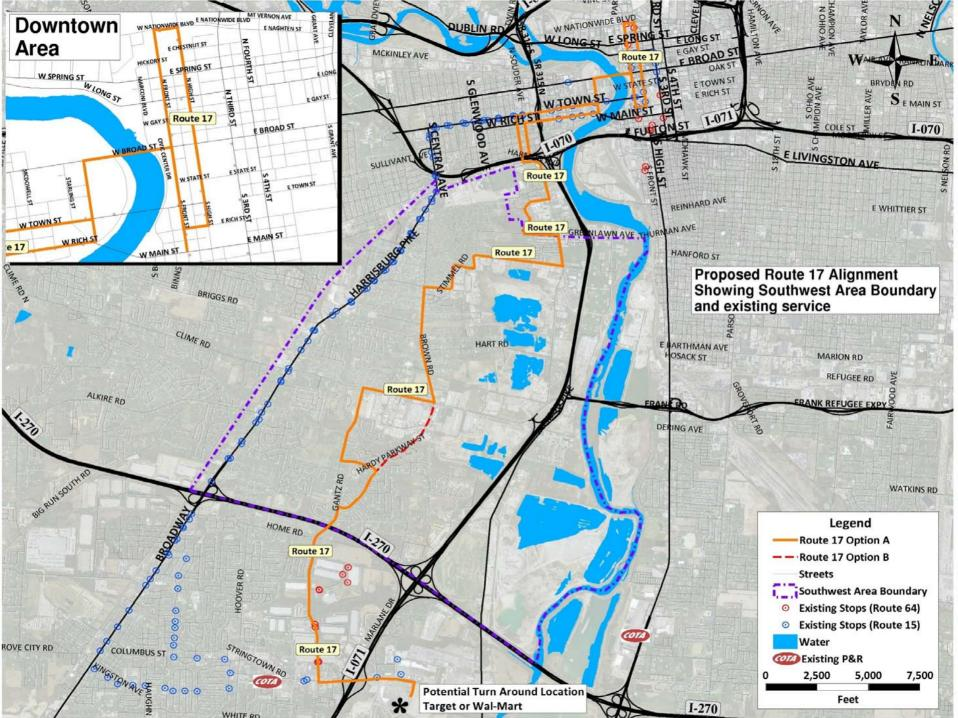
- Summary of issues and maps from 1st Public Workshop
- Development opportunity sites and map













Priorities and Issues

Priorities & Issues

Create a community facility

Need streetlights and sidewalks

Clean up areas/properties

Increase bus service

Limit pollution from industrial areas

Need a more diverse mix of businesses

Improve Frank Road Corridor

Guiding Principles

Increase and maintain recreational sites and facilities

Neighborhoods will be designed and retrofitted where necessary so they are walkable and to increase safety

Urban design standards should be utilized to enhance the sense of place and create community cohesion

People will be able to get around by walking, car, transit, and bicycle.

Minimize negative impacts of industrial uses on residential areas.

Ensure a variety and availability of appropriate compatible residential, commercial and industrial settings.



Urban Design Overview



Supporting Elements for Community Development Principles

- Retail & Services
- Parks & Open Space
- Streetscapes
- Transit
- Parking



Retail & Services

- Having a variety of retail and services to support the community area
- Shopping area nodes
- Residential to office use









Parks & Open Space

- Activities draw people of different ages, cultures, incomes
- Establishes character and is a great feature for the community to enjoy







Streetscapes

- Appearance
- Signage
- Image of area
- Industrial uses
- Safety
- Sidewalks









Role of Transit

- Bus shelters
- Sidewalks
- Safety











Parking

- Parking configuration
- Shared parking
- Excess parking

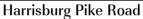






Development Opportunity Sites







Frank Road and Brown Road



Frank Road and Gantz Road

Design Workshop Breakout Sessions

- Four 15 min Stations
- Discussion:
 - Site attributes/challenges, look at alternatives
 - Comments and suggestions included for next public meeting



Next steps

3rd Public Workshop
September 23rd (tentative date)

Agenda

- Review draft land use and urban design policies
- Review draft transportation policies

Contact Info: Adrienne Joly 645-0664 Ben Weiner 462-2784