

Economic Development & Planning DepartmentJames Schimmer, Director

Application for

Residential Fence Permit Residential Construction

Residential Construction Page 1 of 2



(revised 3.15.19)

Property Information					Staff Use Only							
Site Address:					RZ #							
Parcel ID:	Zoning District:		Subdivision:		Τ/Δ π							
Lot Acreage:	Township:		Corner Lot:	Yes No	Approved Denied							
Property Owner Information					Date of Action:							
Name:					Date Filed:							
Address:					Fee Paid:							
					Receipt #:							
Phone #		Fax #			Received By:							
Email:					Floodplain: Yes No							
Applicant Information Same as property owner					Riparian Setback: Yes No							
Name:					Requirements met: Yes No							
Address:					Variance required: Yes No							
					If yes, VA/CU #:							
Phone # Fax #		Fax #			Checklist							
Email:					Completed Application							
Fence Information					Fee Payment (<i>check/money order</i> only)							
Vinyl		Height	ft	New	Site Plan (<i>max. 11"x17"</i>) to scale indicating location of all sections of fence on property as well as height and materials used - See pg. 2							
		Length	ft									
Wood			11	Repair	Applicant Signature							
Chainlink (*Prohibited between street and principal structure per Section 501.024(b))		Setback from property line	ft	Replacement	Applicant certifies that all information							
Other: (please describe)					provided is true and accurate and is submitted to induce the issuance of a Certificate of Zoning Compliance. Applicant agrees to be bound by all provisions of the Franklin County Zoning Resolution. Applicant further agrees to complete all work in accordance with all applicable Federal, State and local laws and regulations. Applicant hereby acknowledges that all work described herein must begin within six (6) months of the date of issuance and be substantially							
Staff Comments/Conditions												
												completed within one (1) year.
							Staff Date					
												Applicant

Date



Economic Development & Planning DepartmentJames Schimmer, Director

Application for

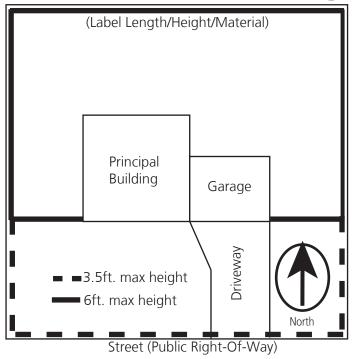
Residential Fence Permit

Residential Construction Page 2 of 2



(revised 3.15.19)

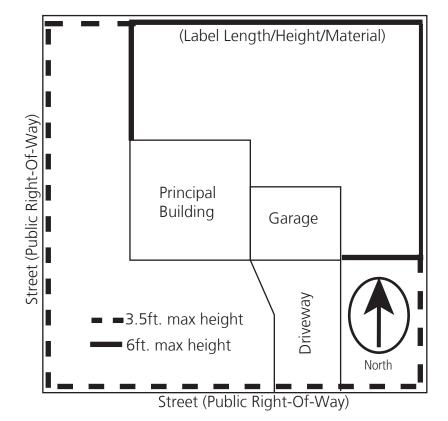
Traditional Lot

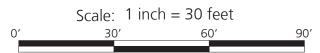


Site Plan Requirements

- North arrow and scale (i.e. 1 inch = 20 feet)
- Property lines, with the exact dimensions of the lot labeled
- Location of fence indicating length, height and material(s) used of all sections
- Thee xact dimensions and location of the principal building (home)
- All easements and utilities
- Regulatory floodplain (Floodway and Floodway Fringe) and riparian setback boundaries, where applicable

*These site plan examples are for reference purposes only.





Note: to scale means feet represented in a measurable form of inches. Example has a scale of 1 inch equals 30 feet. The lot is 120 feet wide so it is drawn at 4 inches wide.